















# **BULLETIN 2**

# MOC Championships 21 - 23 March 2025 WEEK 12

### WELCOME —

Welcome to the **MOC Championship 2025**, a thrilling threestage sprint orienteering competition set in the picturesque region of **Basilicata**. The event will take you through the charming historic towns of Pisticci, Rotondella, and Matera, offering a unique blend of technical courses and breathtaking scenery in the heart of southern Italy.

From the whitewashed alleys of **Pisticci** to the panoramic views of **Rotondella** and the ancient cave dwellings of **Matera**, each stage promises an unforgettable experience, combining the challenge of urban orienteering with the beauty of one of Italy's most captivating regions.

### **CONTENTS** ·

Programme	
Organizing Commettee	
Event Center	
Entries	
Prize Giving Ceremony	
Event Information	

page 2 page 2 page 3 page 3 page 4 page 4





### **PROGRAMME** ·

Stage/Date	Event	Location	Distance from EC
Friday 21 March 2025, STAGE 1	Sprint	Pisticci	46 Km
Saturday 22 March 2025, STAGE 2 <b>WRE</b>	Sprint	Rotondella	19 Km
Sunday 23 March 2025, STAGE 3	Sprint	Matera	92 Km

#### Friday 21 March - STAGE 1 | Pisticci

14:00	Race office opens
14:30	MOC 2025 Opening Ceremony
15:00	First start
17:30	Prize giving ceremony

#### Saturday 22 March - STAGE 2 WRE | Rotondella

10:00	Race office opens
10:30	MOC 2025 - STAGE 2 Opening Ceremony
11:00	First start
13:30	Prize giving ceremony

#### Sunday 23 March - STAGE 3 | Matera

09:00	Race office opens
10:00	First start
12:30	Prize giving ceremony

### **ORGANIZING COMMITTEE** —

Event manager:	Gabriele Viale
Race Director:	Davide Pecora
IOF Adviser:	Jörgen Mårtensson
Maps update:	Pietro Miracco/Augusto Cavazzani
Event Office:	Mara Pegoretti (pwt@orienteering.it)
Course Setters:	Riccardo Scalet, Tommaso Scalet
Start:	Vincenzo Sonnessa/Bernardo Madia
IT:	Francesco Danisi
Media:	Daniela Pierpaoli, Annarita Scalzotto, Giorgio Tonda
Organizing Club:	PARK WORLD TOUR ITALIA S.S.D. S.R.L. in cooperation
	with FISO Basilicata, CIRCOLO VELICO POLICORO
	MAGNA GRECIA A.S.D. , IDEA VIAGGI



### **EVENT CENTER**

The Event Center is at **Hotel & Village Toccacielo** Address: <u>Contrada Laccata, 75020 Nova Siri MT, Italia</u>

#### **Opening hours:**

The Event Center opens on the 20th March from 18:00 to 19:30 During the events the Event Center will be the race office at the competition arena.



### **ENTRIES**

#### **Competitive classes:**

MW-12, MW16, MW-20, MWE, MW40+, MW50+, MW60+, MW65+, MW70+, M80.

#### Non competitive classes:

Open S, Beginners.

\*For these classes there will not be the 3 days final ranking.

### ENTRY FEES

Non competitive and competitive classes: **€ 95/three races** (€35/race if paid on-site) The entry includes 3 races + T-shirt.

### PAYMENT

Registrations must be paid in advance via a single bank transfer for each club. Please send an email first to pwt@orienteering.it.

**IBAN**: <u>IT86O0873228584000000768146 (</u>5° letter is letter O like Oscar) **SWIFT**: <u>ICRAITRRKC0 (</u>last number is ZERO)



### **PRIZE GIVING CEREMONY**

For each stage, the **winners** of all competitive classes will be rewarded.

For the **MOC Championship**, Top 3 Elite and the winners of competitive classes will be awarded.

### **SCORES**

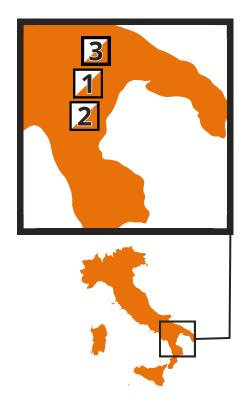
For the final ranking of the MOC Championship, the total time will be calculated by summing up all race times.

### PRIZES

For the top 3 Men and Women Elite of the XX edition MOC Mediterranean Open Championships Orienteering.

1° WM = 500€ 2° WM= 250€ 3° WM = 200€

### **EVENT INFORMATION**





STAGE 1 - Friday, March 21 Pisticci (MT) SPRINT IsSprom 1:3 000 | 2,5m



STAGE 2 - Saturday, March 22 Rotondella

**SPRINT** IsSprom 1:3 000 | 2,5m



STAGE 3 - Sunday, March 23 Matera SPRINT

IsSprom 1:3 000 | 2,5m



### **PUNCHING SYSTEM**

The punching system used is SPORTident SIAC Air+. You can hire Sport-Ident (no Air+) for €3 a day.

### LIVELOX

At the end of the competitions, the course maps will be available on Livelox, and it will be possible to add your own GPS tracks.

### STAGE 1 - Pisticci | Friday 21 March -

Terrain	Urban paved with a mix of narrow roads and several small stairs. No oriente-ering shoes allowed!
Мар	1:3000/2,5m for all classes. All maps are in A4 format – Mapped 02/2025 NEW! A.Cavazzani P. Miracco
Courses	Riccardo Scalet
Notes	The competition area has limited traffic but some cars might still be driving along the streets.
Race Arena	Piazza Johnny Lombardi – Anfiteatro La Salsa – <u>Google maps link</u> <u>HERE</u>
Parking	Free parking at Pisticci football stadium – <u>Google maps link HERE</u> from the par-king to the meeting point is 400m walk.
Toilets	at the arena

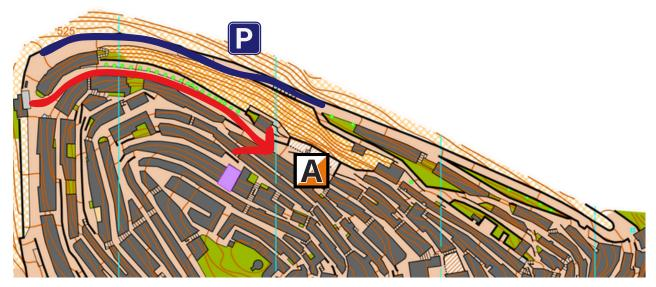


Start	At the meeting point. Start lists will be available HERE
First Start	15:00 AM
Results	live results will be available <u>HERE</u>
Livelox	maps and routes from the event will be <b>HERE on Livelox</b>



## STAGE 2 - Rotondella | Saturday 22 March -

Terrain	Urban paved with a mix of narrow roads and several small stairs. Some sections presents steep stairs, be careful! No orienteering shoes allowed!
Мар	1:3000/2,5m for all classes. All maps are in A4 format – Mapped 11/2019 Tommaso Scalet/Janos Manarin
Courses	Tommaso Scalet
Notes	Some fo the streets are paved with stones and in case of rain they are slippery.
Race Arena	Piazza della Repubblica – <u>Google maps link HERE</u>
Parking	Free parking along the street toward the centre – <u>Google maps link</u> <u>HERE</u> from the parking to the meeting point is 500m walk
Toilets	100m from the meeting point, follow the indications

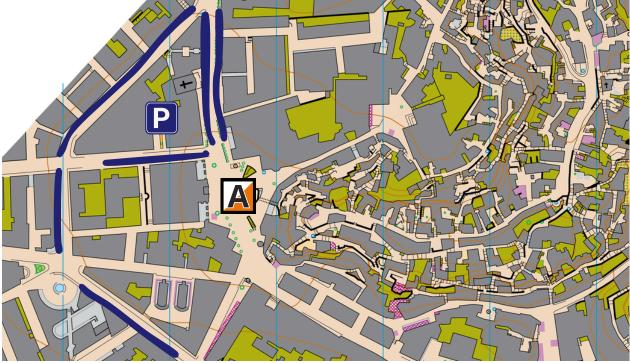


Start	200m from the meeting point. Start lists will be available <u>HERE</u>
First Start	11:00 AM
Results	Live results will be available <u>HERE</u>
Livelox	Maps and routes from the event will be <u>HERE on Livelox</u>
Additional info	After the race, there will be a tasting of local foods, and it will be possible to have lunch in the town center at affordable prices.



## STAGE 3 - Matera| Sunday 23 March

Terrain	Urban paved with a mix of narrow roads and several small stairs. Some sections presents steep stairs, be careful! No orienteering shoes allowed!
Мар	1:3000/2,5m for all classes. All maps are in A4 format – Map update 11/2019 T.Scalet/J.Manarin
Courses	Tommaso Scalet
Notes	Some fo the streets are paved with stones and in case of rain they are slippery.
Race Arena	Piazza Vittorio Veneto – <u>Google maps link HERE</u>
Parking	There are numbers free and payment public parking spots in the area around the arena
Toilets	Public toilets available at the arena for a fee.



Start	300m from the meeting point. Start lists will be available <b><u>HERE</u></b>
First Start	10:00 AM
Results	Live results will be available <u>HERE</u>
Livelox	Maps and routes from the event will be <b>HERE on Livelox</b>